

IMMINGHAM EASTERN RO-RO TERMINAL



Appendix 4 to Proposed Changes Notification Report – Works Plans

Document 10.3.6

APFP Regulations 2009 - Regulation 5(2)(q)

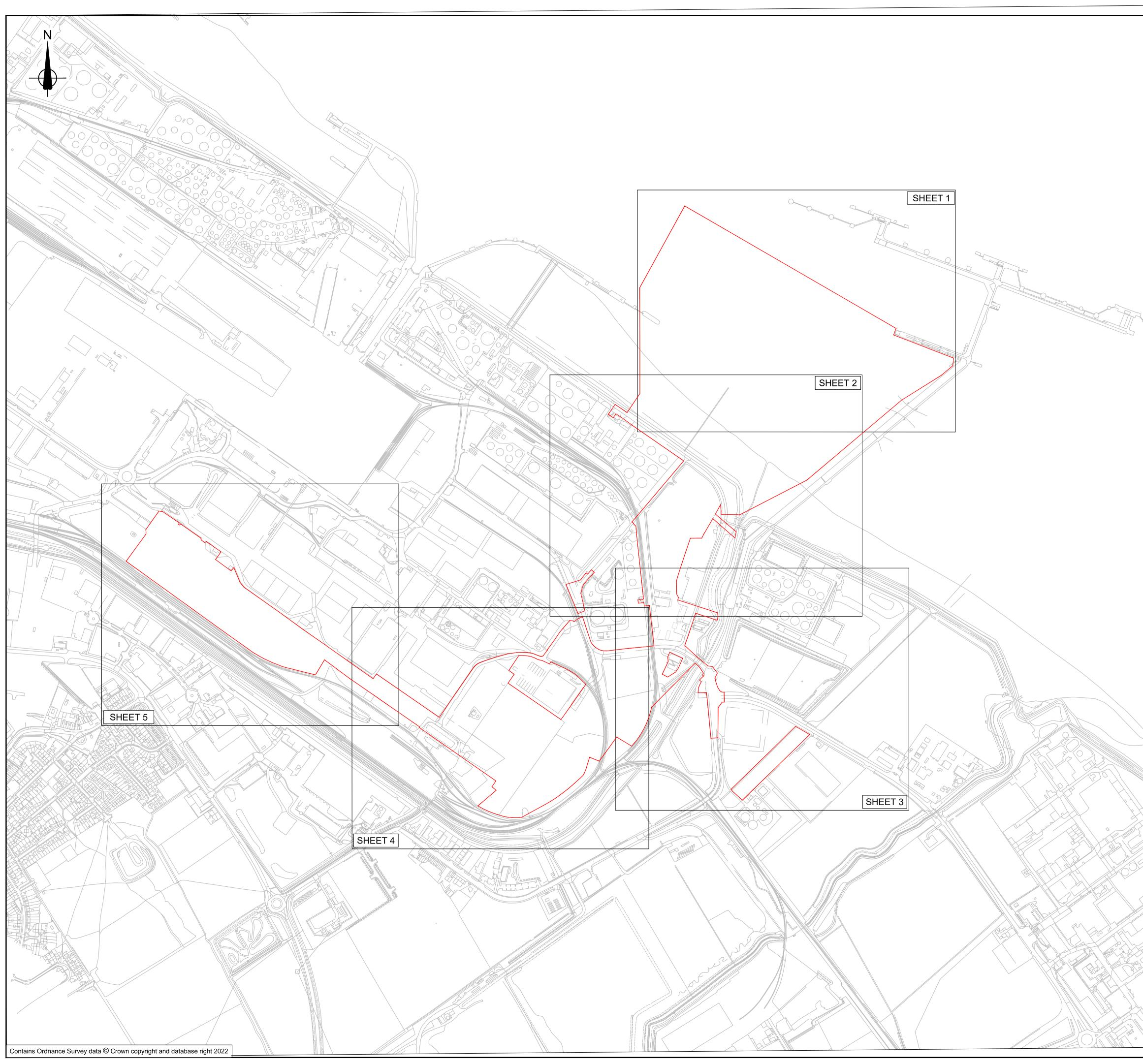
PINS Reference – TR030007

October 2023

Document Information

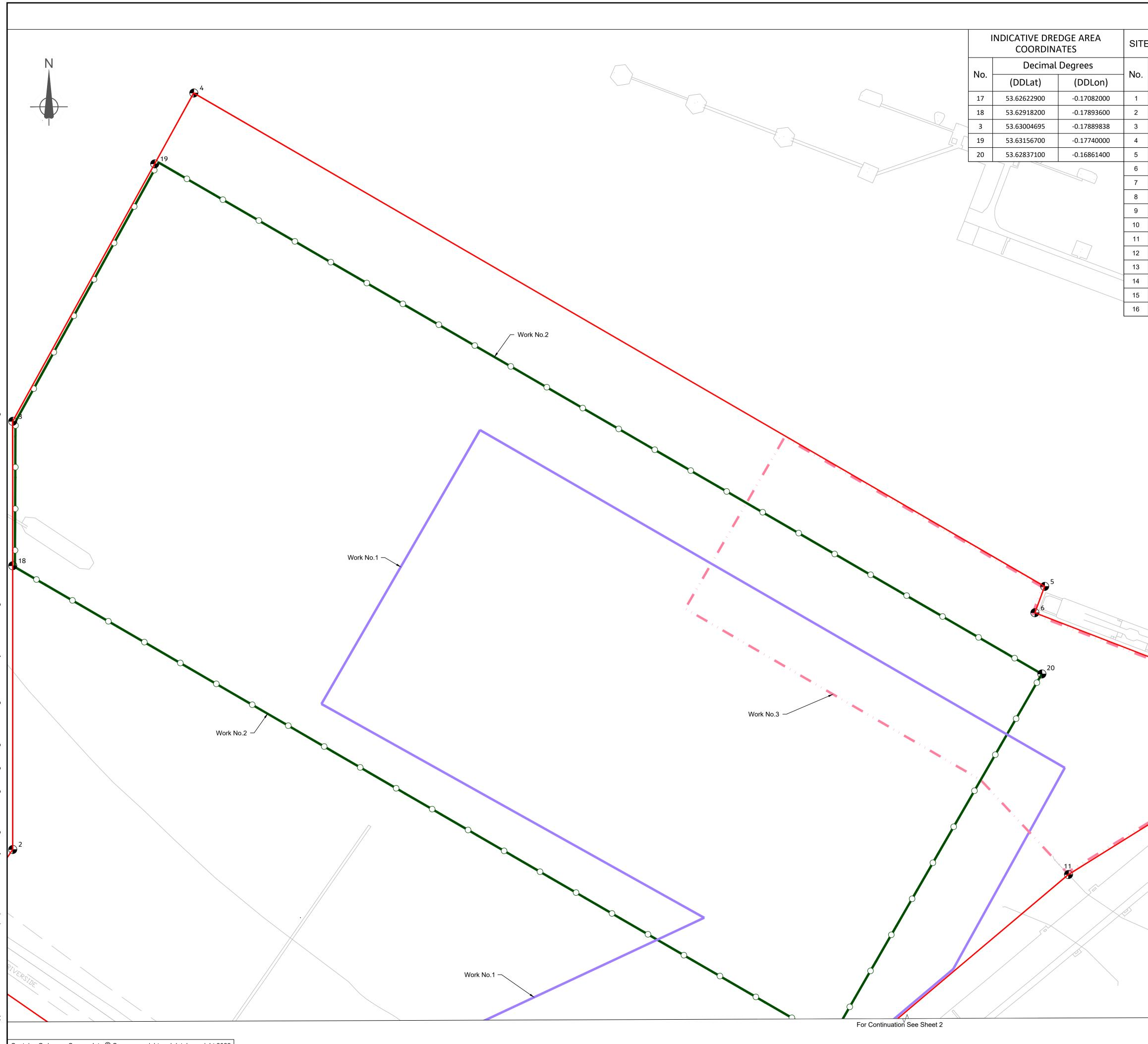
Document Information					
Project	Immingham Eastern Ro-Ro Terminal				
Document title	Appendix 4 to Propose Plans	ed Changes Notification Report – Works			
Commissioned	Associated British Ports				
by					
Document ref	10.3.6				
APFP Reg	Regulation 5(2)(q)				
2009					
Prepared by	ABP Project Team				
	· · · · ·				
Date	Version	Revision Details			

Date	Version	Revision Details
10/2023	01	



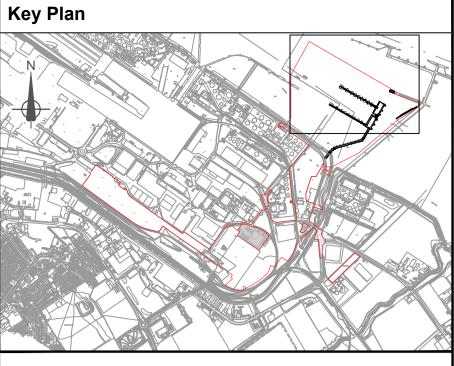
	Key Plan	
	General Notes:	
	 All dimensions are in metres unless of Numbered works are references to we Development) to the Development C The works will be subject to Detailed accordance with the Development Cc These works plans should be read in Engineering Sections and Plans. The 	orks in schedule 1 (Authorised consent Order. Design Development in onsent Order. conjunction with the
	provides for vertical deviation with re works shown on the Engineering Sect	ference to the levels of the
	Legend	
2	Order limits	
	0 50 100 150 200 250 3	300 350 400 450 500
	SCALE 1:5000 (A1)	METRES
	SCALE 1:10000 (A3)	
	P03 October 2023 For Consultation	AE RH RH CN
	P02 February 2023 Submission Version	BHW RH RH CN
	P01 January 2023 Submission Version	BHW RH RH CN
17	Rev Rev. Date Purpose of revision	Orig Check Rev App
\mathcal{N}	٦	ha
	Jaco	DS.
	95 Bothwell St, Glasgow Tel:+44(0)141 243 8000 Fax:+∢	v, G2 7HX
	www.jacobs.com	
	Client	
	ASSO BRITI	JCIATED
		SH PORTS
	Project	
		ASTERN
IN XXEN MIN		

	RO-RO TERMINAL		
Drawing title			
	WORKS PLAN KEY PLAN REGULATION 5(
Drawing status	SUBMISSION VERS	SION	Suitability
Scale	1:5000 @ A1		
Jacobs No.	B2429400		Rev
Client No.			P03
© Copyright 2022 Jacobs L	0-JAC-00-ZZ-DR-Z	nis document are the proper	
copyright. Limitation: This to, and issued in accordance	nent in whole or in part without the written permission of J drawing has been prepared on behalf of, and for the excl a with, the provisions of the contract between Jacobs and r, or in respect of, any use of, or reliance upon, this drawing	usive use of Jacobs' Client, the Client. Jacobs accepts	and is subject



SITE BOUNDARY COORDINATES

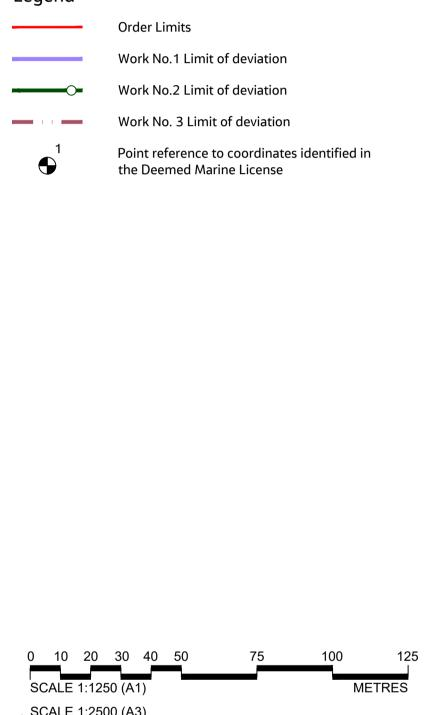
Decimal Degrees				
(DDLat)	(DDLon)			
53.62711082	-0.17945401			
53.62748148	-0.17900879			
53.63004695	-0.17889838			
53.63198621	-0.17698784			
53.62889877	-0.16853665			
53.62874293	-0.16864159			
53.62841556	-0.16731805			
53.62814789	-0.16623593			
53.62796289	-0.16626613			
53.62773154	-0.16676010			
53.62716945	-0.16837082			
53.62528877	-0.17232390			
53.62449396	-0.17508587			
53.62512213	-0.17508070			
53.62520845	-0.17512325			
53.62526900	-0.17522649			



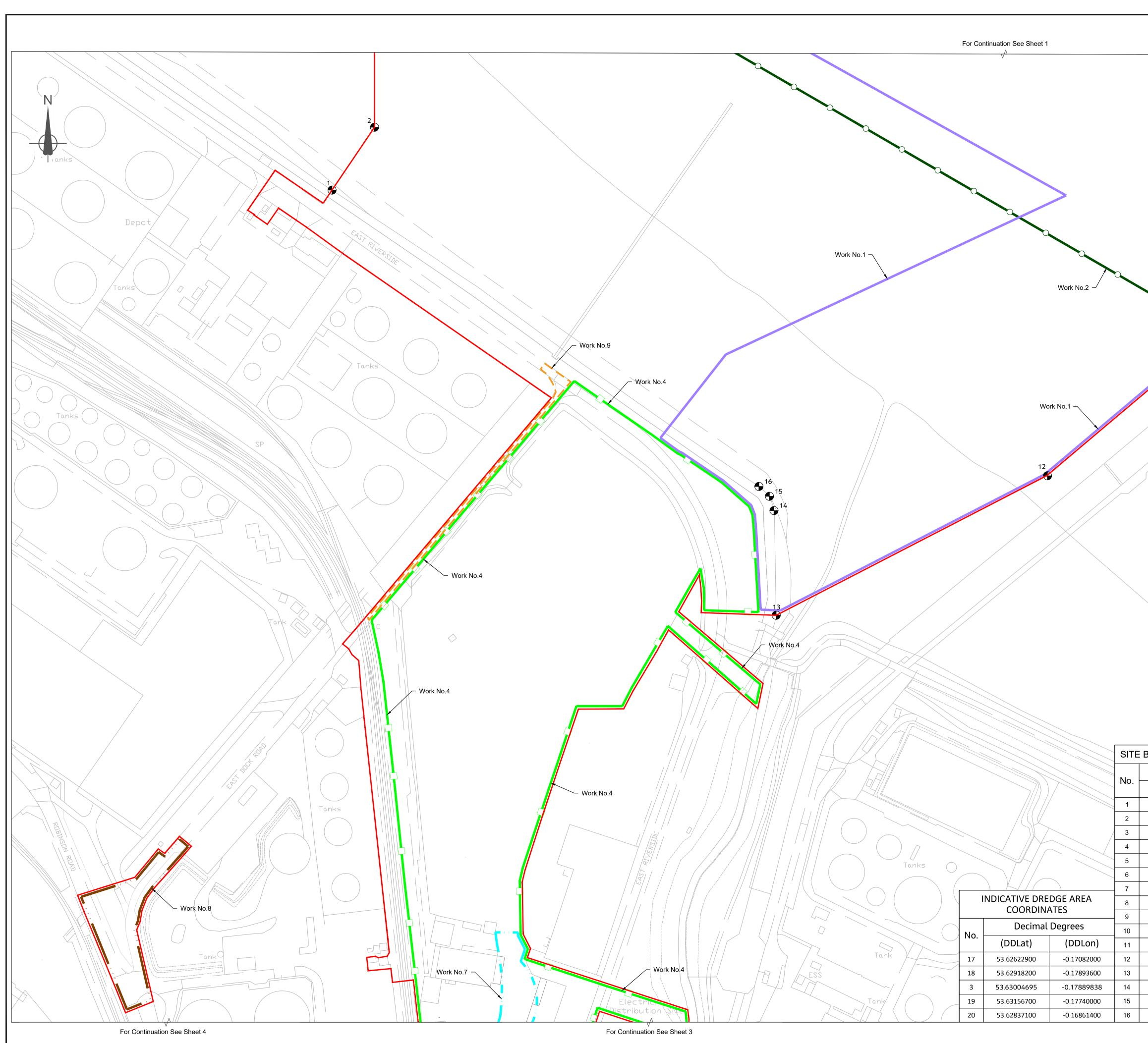
General Notes:

- 1. All dimensions are in metres unless otherwise stated.
- 2. Numbered works are references to works in schedule 1 (Authorised Development) to the Development Consent Order.
- 3. The works will be subject to Detailed Design Development in accordance with the Development Consent Order.
- 4. These works plans should be read in conjunction with the Engineering Sections and Plans. The Development Consent Order provides for vertical deviation with reference to the levels of the works shown on the Engineering Sections and Plans.

Legend



	0	10 20 SCALE 1:12		75	10		12 TRES	25
		SCALE 1:25	· · /					
	P03	October 2023	For Consultation		AE	RH	RH	CN
8	P02	February 2023	Submission Version	1	BHW	RH	RH	CN
	P01	January 2023	Submission Version	1	BHW	RH	RH	CN
2	Rev	Rev. Date	Purpos	e of revision	Orig	Check	Rev	Apprv
10			95 Bothv Tel:+44(0)141 24	well St, Glasgow, G 3 8000 Fax:+44((www.jacobs.com	2 7HX			
	Client		BP	ASSO BRITIS	CIATE SH PO	D RT	S	
	Project			GHAM EAS				
	Drawin	-	REGUL	KS PL ATION ET 1 C	5(2)(i)		
	Drawin	g status	SUBMI	ISSION V	ERSION			uitability S4
	Scale		1:1250 @ A1					
	Jacobs		B2429400					
		g number	D-JAC-00	0-ZZ-DF	R-ZZ-0	402		P03
	C Copyr Use or co copyright. to, and iss	ight 2022 Jacobs U pying of this docum Limitation: This sued in accordance	K. Limited. The concepts in the whole or in part wi drawing has been prepare with, the provisions of the , or in respect of, any use	s and information conta ithout the written permi- ed on behalf of, and for ne contract between Ja	ained in this docum ssion of Jacobs cor r the exclusive use cobs and the Client	ent are the nstitutes an of Jacobs' (Jacobs ad	property o infringeme Client, and	ent of is subject



Contains Ordnance Survey data ${
m C}$ Crown copyright and database right 2022

(DDLat)

53.62748148

53.63004695

53.63198621

53.62889877

53.62874293

53.62841556

53.62796289

53.62773154

53.62716945

53.62528877

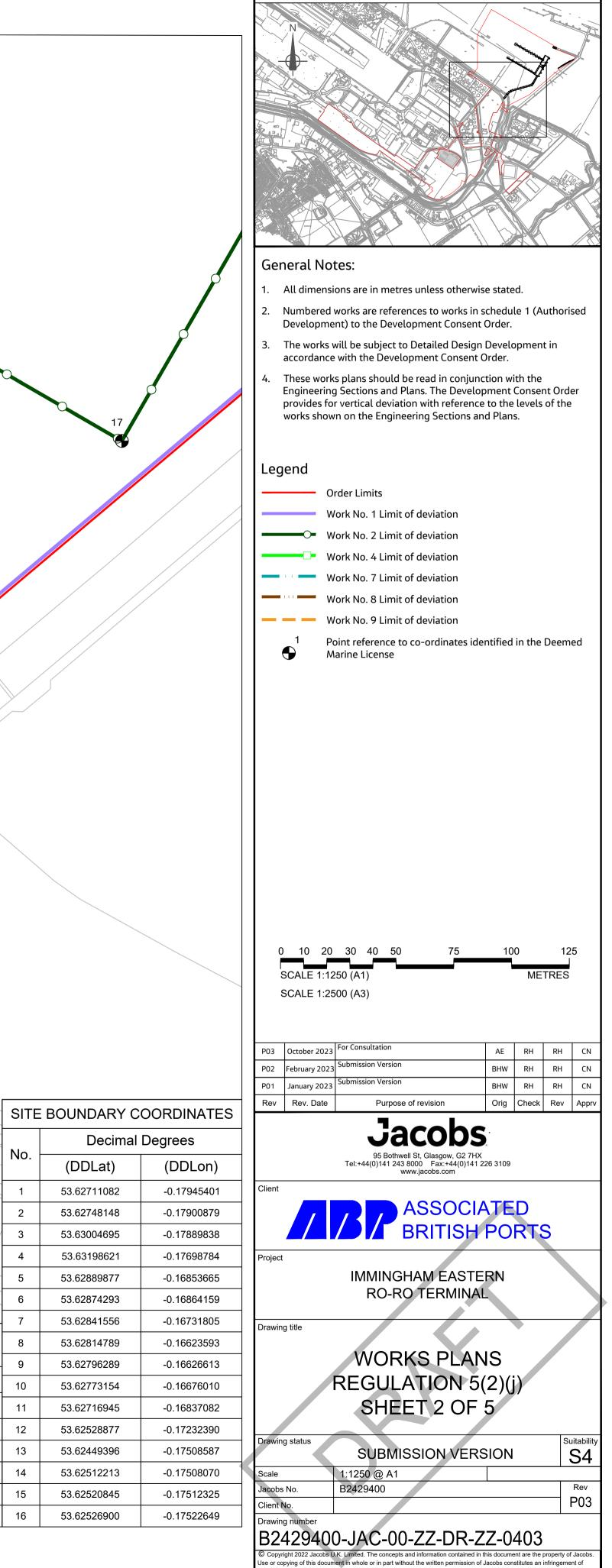
53.62449396

53.62512213

53.62520845

53.62526900





copyright. Limitation: This drawing has been prepared on behalf of, and for the exclusive use of Jacobs' Client, and is subjec to, and issued in accordance with, the provisions of the contract between Jacobs and the Client. Jacobs accepts no liability or sibility whatsoever for, or in respect of, any use of, or reliance upon, this drawing by any third party

